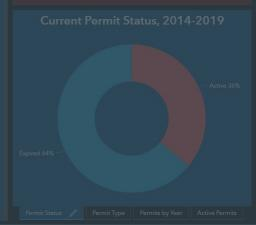
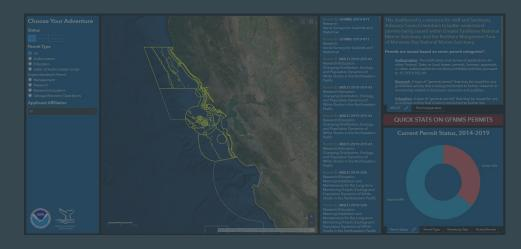
GFNMS Permit Dashboard November 19, 2020 Sanctuary Advisory Council



Permit Dashboard

- Permit dashboard & project parameters
- Demonstration
- Product discussion



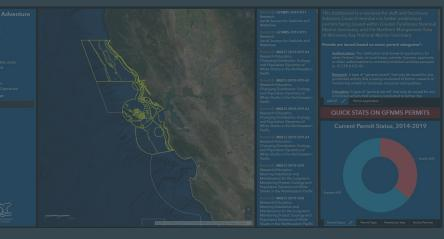
Permit Dashboard

- A tool used to visualize locations of permitted actions issued within Greater
 Farallones National Marine Sanctuary, and the Northern Portion of Monterey Bay
 National Marine Sanctuary
- A tool used to measure number and type of permits issued per quarter/annually

• An assessment tool to evaluate how many and what type of permits have been

issued for a specific area

This is a qualitative tool and does not quantitatively measure cumulative impacts



Project Parameters

- Target audience: <u>SAC members</u> & <u>GFNMS staff</u>
- Updated quarterly, just prior to Sanctuary Advisory Council meetings
- Initial build includes permits between 2014-2019
- Permit denials, withdrawals and permit applications under review are not included in the dashboard
- Mapped areas are based on permitted locations not reported activities
- MULTI permits included in the dashboard show permitted activities only in GFNMS and the Northern Portion of MBNMS
- Amendments are included
- Approximate permitted shipwreck explorations are included in the dashboard