Search

Visit → Get Involved →

Learn -

Science -

About **▼**

Manage -

News **▼**

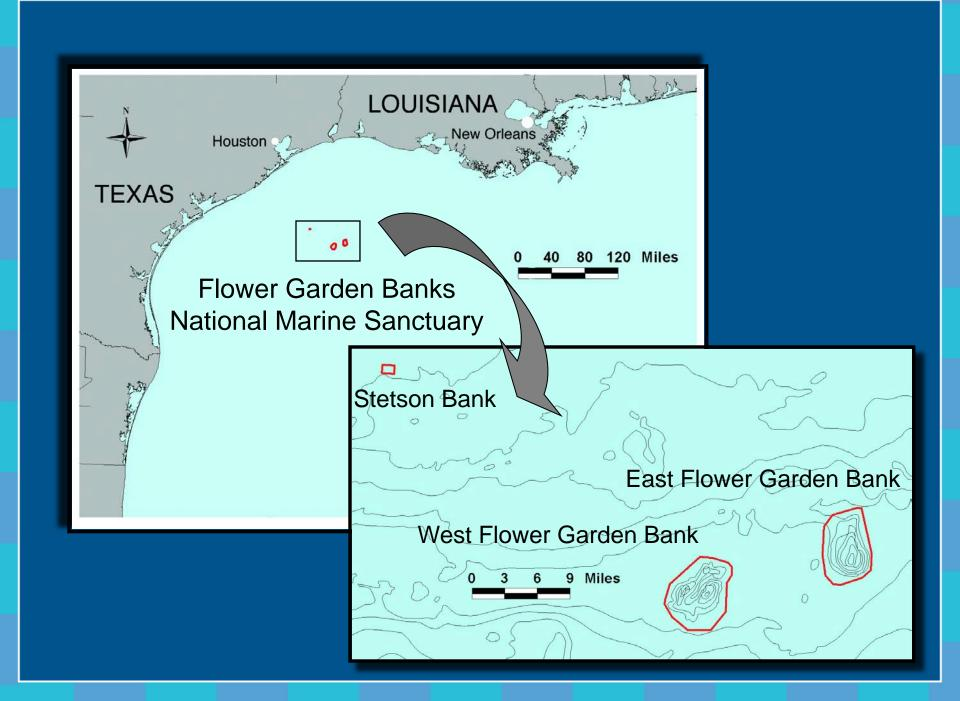
Protect +

Images -

Documents -



Expansion Proposed Rule – Published May 1, 2020



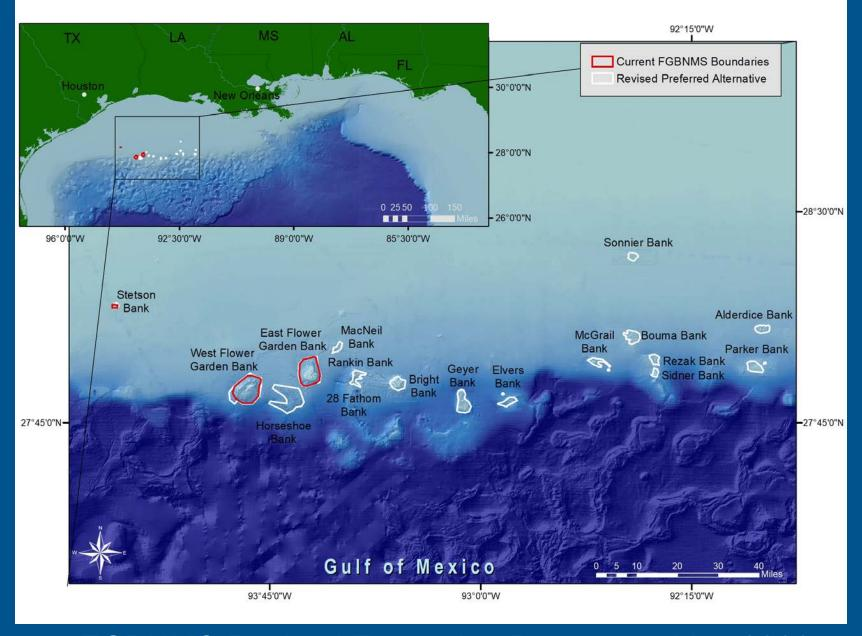
Remarkable Reefs of the Flower Garden Banks











FGBNMS Revised Expansion Proposal – May 2020








Deep Coral
Communities of the
northwestern Gulf of
Mexico

Flower Garden Banks NMS Expansion – Proposed Rule

- Portions of 14 additional reefs and banks
- 104 square mile increase for a total of 160 square miles
- Apply existing regulations within the new areas
- Solicit public comment through July 3, 2020
 - 3 virtual public meetings
 - June 8, 2020 1:00 3:00 pm CDT
 - June 8, 2020 6:00 8:00 pm CDT
 - June 11, 2020 6:00 8:00 pm CDT
- Specific input requested on 3 areas
 - Boundary configurations
 - Pelagic longline gear exemption
 - Spearfishing gear exemption



Flower Garden Banks National Marine Sanctuary Revised Management Plan

- Process began in 2007
- Draft released October 2010
- Final Plan released April 27, 2012
- Regulations effective May 29, 2012
 - Sanctuary Expansion
 - Education and Outreach
 - Research and Monitoring
 - Resource Protection
 - Visitor Use
 - Operations and Administration

Office of National Marine Sanctuaries National Oceanic and Atmospheric Administration







DRAFT ENVIRONMENTAL IMPACT STATEMENT: SANCTUARY EXPANSION VOLUMES I & II



June 2016

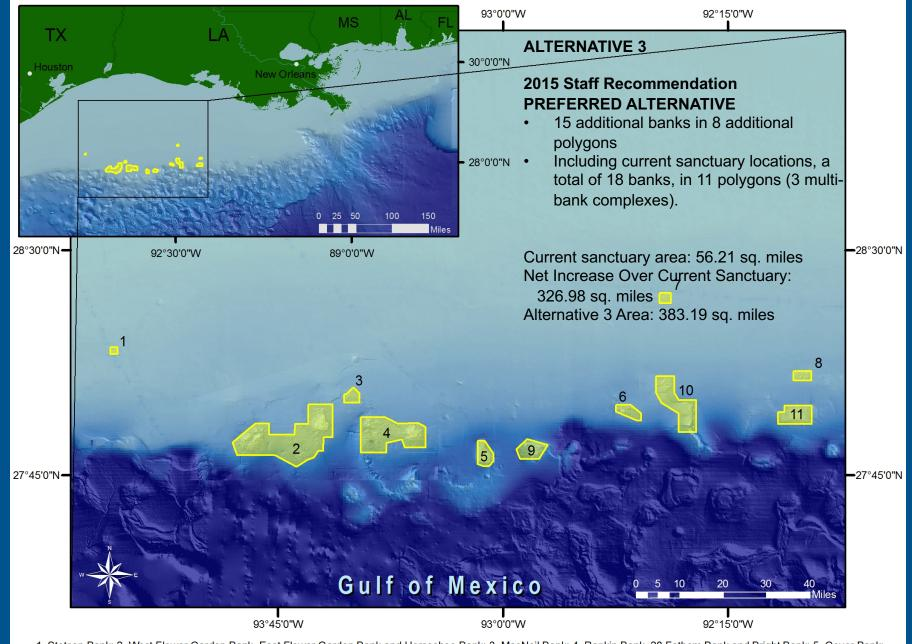
http://flowergarden.noaa.gov

DRAFT ENVIRONMENTAL IMPACT STATEMENT

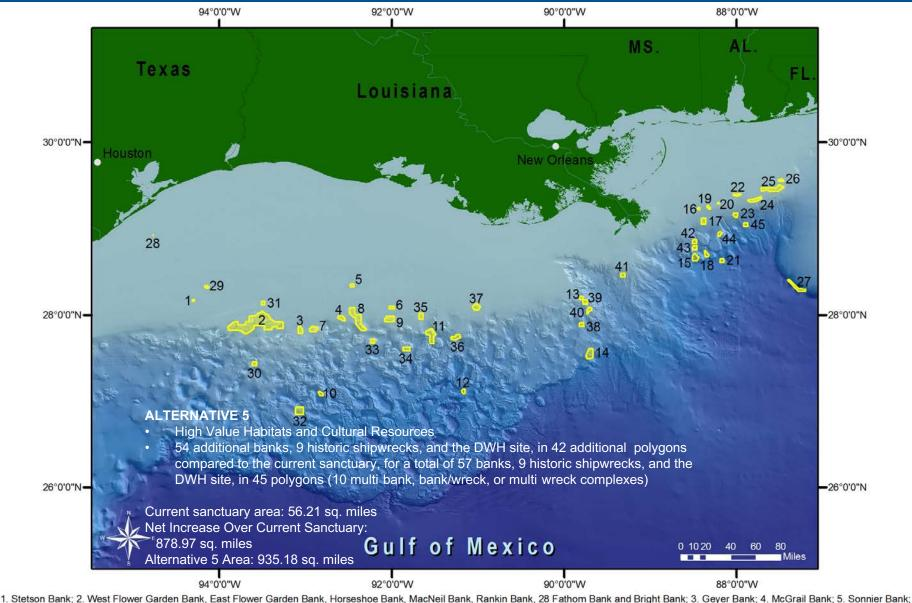
SANCTUARY EXPANSION

DATE OF RELEASE: June 10, 2016

PUBLIC COMMENT PERIOD: June 10 – August 19, 2016



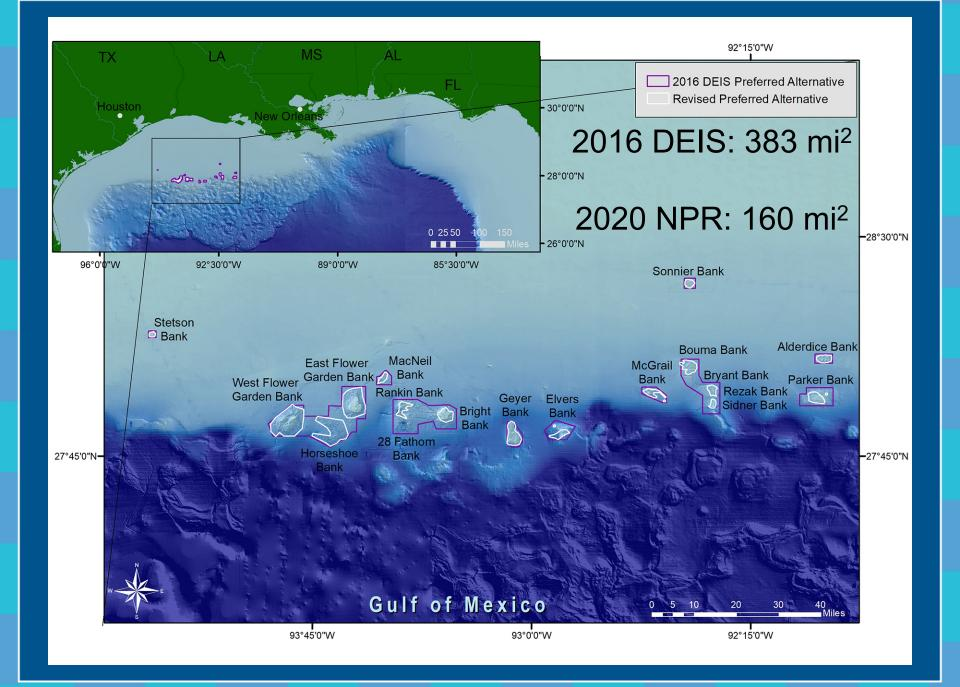
1. Stetson Bank; 2. West Flower Garden Bank, East Flower Garden Bank and Horseshoe Bank; 3. MacNeil Bank; 4. Rankin Bank, 28 Fathom Bank and Bright Bank; 5. Geyer Bank; 6. McGrail Bank; 7. Sonnier Bank; 8. Alderdice Bank; 9. Elvers Bank; 10. Bouma Bank, Bryant Bank, Rezak Bank and Sidner Bank; 11. Parker Bank



Stetson Bank; 2. West Flower Garden Bank, East Flower Garden Bank, Horseshoe Bank, MacNeil Bank, Rankin Bank, 28 Fathom Bank and Bright Bank; 3. Geyer Bank; 4. McGrail Bank; 5. Sonnier Bark
6. Alderdice Bank; 7. Elvers Bank; 8. Bouma Bank, Bryant Bank, Rezak Bank, Sidner Bank, Tresslar Bank and Antoine Bank; 9. Parker Bank; 10. Hidalgo Basin Rim; 11. Assumption Dome;
12. St. Tammany Basin Rim; 13. Henderson Ridge North; 14. Henderson Ridge South; 15. Biloxi Dome, R. E. Lee* and U166*; 16. Mountain Top; 17. Viosca Knolls West;
18. Gloria Dome and Deepwater Horizon*; 19. Alabama Alps, 36 Fathom Ridge; 20. West Addition Pinnacles; 21. Dauphin Dome; 22. Shark Reef, Double Top, Triple Top; 23. Viosca Knolls East;
24. Ludwick-Walton and West Delta Mounds; 25. Yellowtail, Cat's Paw, Roughtongue, Corkscrew; 26. Far Tortuga; 27. Desoto Canyon/West Florida Escarpment; 28. USS Hatteras*; 29. Claypile Bank;
30. Galvez/Frye Basins Ridge; 31. 29 Fathom Bank; 32. Monterrey Wrecks*; 33. Tunica Mound; 34. Jeanerette Dome; 35. Jakkula Bank; 36. Penchant Basin Rim; 37. Ewing Bank;
38. Henderson Ridge Mid-South; 39. GulfOil*; 40. Henderson Ridge Mid-North; 41. GulfPenn*; 42. Whiting Dome; 43. Mardi Gras*; 44. Horn Dome; 45. Anona*




Boundary Expansion Working Group – May 2018









http://flowergarden.noaa.gov