Gulf of the Farallones National Marine Sanctuary

Marine Debris Monitoring and Assessment Pilot Project







WHAT?





- This is a pilot project of NOAA's Office of Response and Restoration under the Marine Debris Program
- The pilot project will conduct surveys with newly designed and standardized protocol
- Part of a larger effort to mitigate ocean sourced debris











HOW?



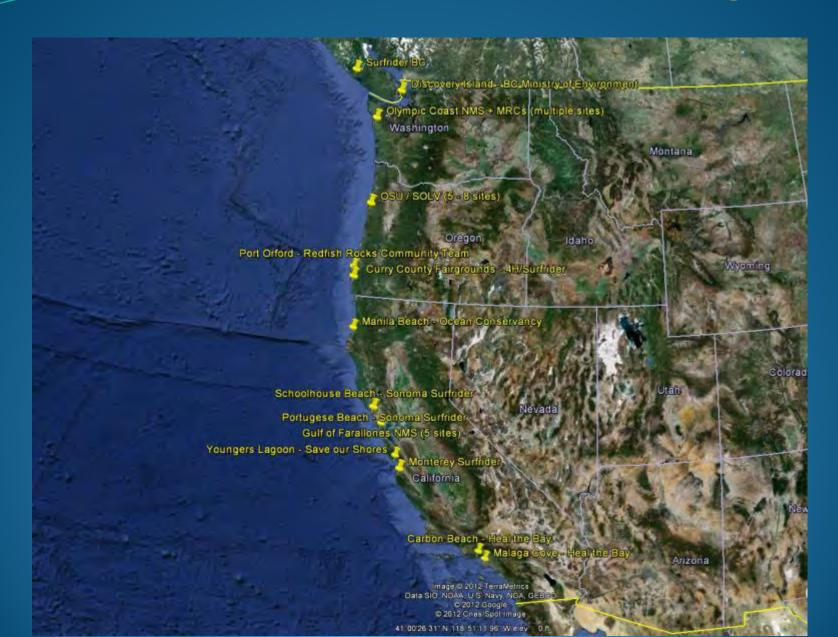
- Establish a long-term year-round marine debris monitoring program and to inform beach managers
- Site-specific baseline information about debris deposition rates and seasonal trends to determine when to focus our efforts
- Site-comparison for evaluating the scope of the marine debris pollution problem along our coastline
- Inform future regional and national policy for controlling and mitigating marine debris

METHODS

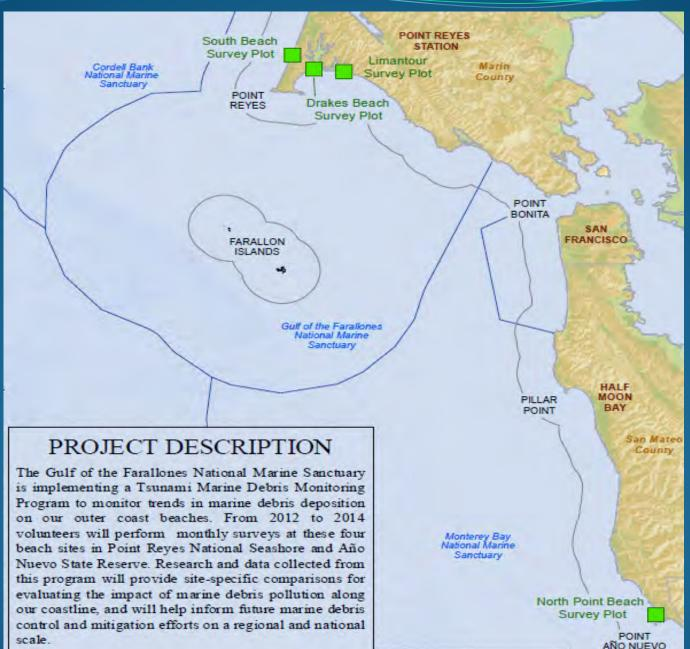
- Monthly standing stock surveys at four beaches
- Teams of two will survey their 100m long plot and record the presence of marine debris (≥2.5cm)
- Data will be submitted monthly by volunteers and sent biannually to NOAA headquarters



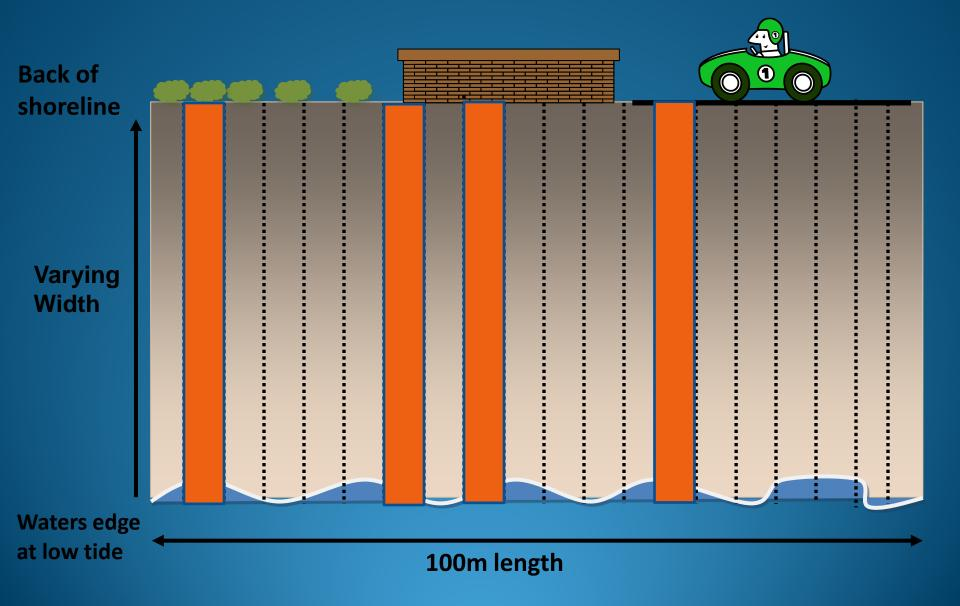
West Coast Partners and Monitoring Sites



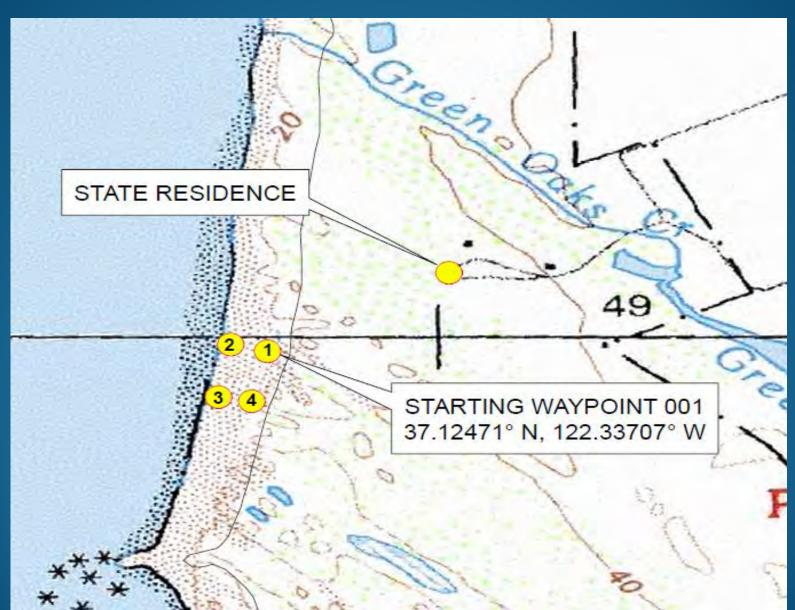
Program Scope and Plot Locations



The Plot....



Plot at North Point beach Año Nuevo State Reserve



If you see potential tsunami debris, report it to disasterdebris@noaa.gov

Interested in more information?
Visit NOAA's Marine Debris Website

www.marinedebris.noaa.gov







Kate Bimrose
Marine Debris Program Coordinator

Kate.bimrose@noaa.gov

(415) 970-5245



