# BEACH WATCH: SIMON MARINE PROTECTED AREAS MAPPING TOOL

Adelaide Oneal Stanford University

Farallones Marine Sanctuary Association Kirsten Lindquist Gulf of the Farallones National Marine Sanctuary Jan Roletto Monterey Bay National Marine Sanctuary Steve Lonhart



## Outline

- Background
  Objectives
  Methodology
  Results
  Next Steps
- □ Summary
- Acknowledgements

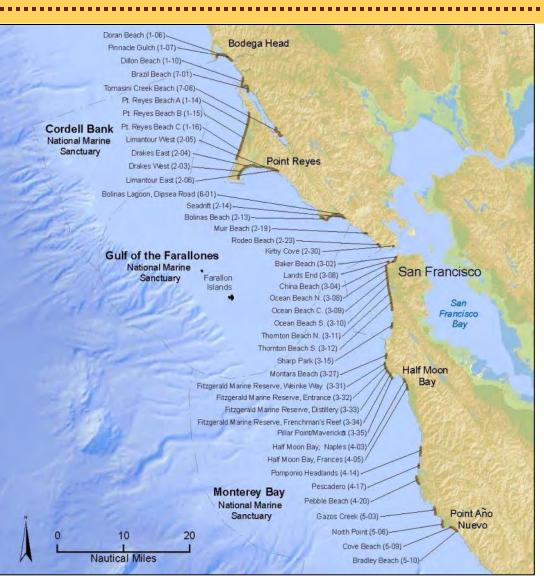


## Background

- □ 1981 GFNMS designated
- 1993 Beach Watch program begins
- 1995 FMSA created







## Background

- Networking
- Communication
- Directory of resources

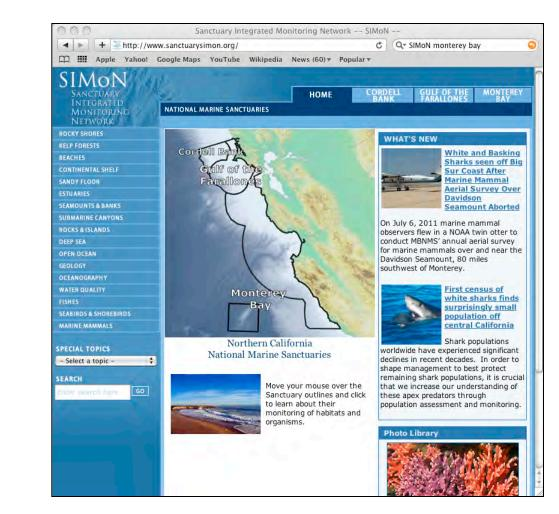


SANCTUARIES TM

**GULF OF THE** 

**FARALLONES** 





-----

## Objectives





- Contribute to the characterization of sanctuary bird and mammal resources
- Contribute to the body of information to help determine resources at risk
- Increase awareness of availability and application of Beach Watch data to researchers, natural resource managers, and the public

# Methodology

- Run queries
- Select photos
- Compile tables
- Create graphs
- Upload photos and data to SIMoN





8/4/2011

8

### Point Reyes Beach A, 1-14, Marin County



Beach profiles showing seasonal change Mar 2007 (left), Oct 2007 (right).

Photo credit: GFNMS/FMSA

8/4/2011

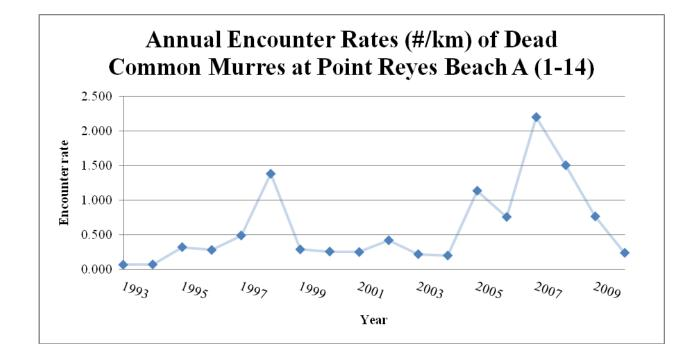
Cumulative encounter rates (#/km) for the three most common dead marine mammal and bird species at Point Reyes Beach A (1-14), 1993-2011 (number of surveys= 397)					
California Sea Lion	0.063	Common Murre	0.662		
Harbor Seal	0.021	Northern Fulmar	0.588		
Northern Elephant Seal	0.011	Western Gull	0.113		

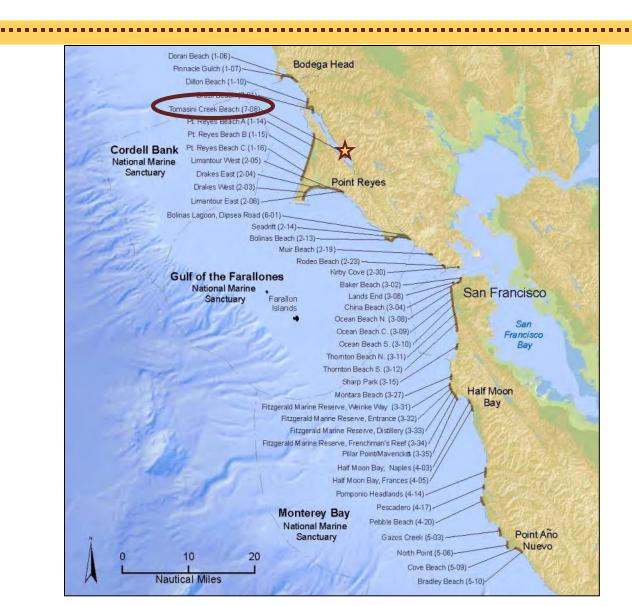
Cumulative encounter rates (#/km) for the three most common live marine mammal and bird species at Point Reyes Beach A (1-14), 1993-2011 (number of surveys= 397)				
California Sea Lion	0.110	Sanderling	34.520	
Cetacean (unidentified)	0.068	Brown Pelican	5.817	
Harbor Seal	0.261	California Gull	12.157	

10



Photo credit: GFNMS/FMSA





8/4/2011

#### 13

#### Tomasini Creek Beach, 7-06, San Mateo County




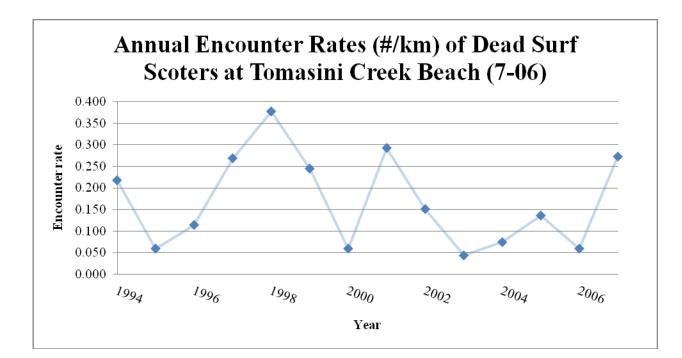
Beach profiles showing seasonal change Aug 2010 (left), Dec 2010 (right).

Photo credit: GFNMS/FMSA

Cumulative encounter rates (#/km) for the three most common dead marine mammal and bird species at Tomasini Creek Beach Beach (7-06), 1994-2011 (number of surveys= 307)				
California Sea Lion	0.002	Surf Scoter	0.049	
Harbor Seal	0.001	Common Murre	0.025	
		Western Grebe	0.025	
		Glaucous-winged Gull	0.013	

Cumulative encounter rates (#/km) for the three most common live marine mammal and bird species at Tomasini Creek Beach Beach (7-06), 1994-2011 (number of surveys= 307)			
Harbor Seal	0.044	Greater Scaup	10.620
		Double-crested Cormorant	9.465
		Bufflehead	7.234





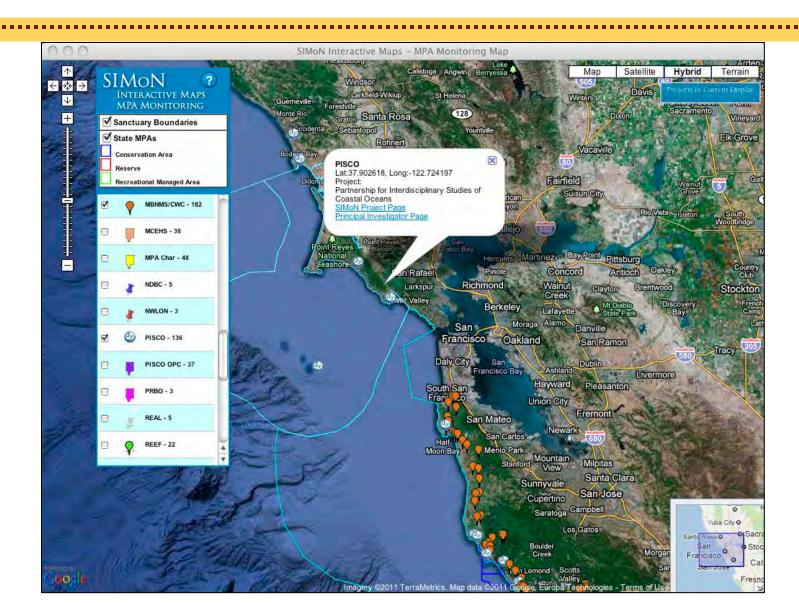
### **Next Steps**

#### 17

SIMON -- Interactive Maps + Thttp://www.sanctuarysimon.org/regional\_sections/maps/index.php Q+ SIMoN interactive map G Ċ Apple Yahoo! Google Maps YouTube Wikipedia News (50) \* Popular\* m MONTEREY CORDELL GULF OF THE FARALLONES HOME NATIONAL MARINE SANCTUARIES MONITORING NETWORK **ROCKY SHORES** Home: Interactive maps **KELP FORESTS** INTERACTIVE MAPS BEACHES CONTINENTAL SHELF What is GIS? SANDY FLOOR Click here for information on the interactive mapping tools. (68 KB PDF) ESTUARIES SEAMOUNTS & BANKS SUBMARINE CANYONS LAUNCH MAP VIEWER MPA Monitoring Map ROCKS & ISLANDS The SIMoN MPA Monitoring Map is a Google Maps application. DEEP SEA designed to facilitate coordination amongst investigators to **OPEN OCEAN** understand and manage State Marine Protected Areas in the region. Contact Steve Lonhart at (831) 420-3661 or steve.lonhart@noaa.gov for guestions, comments, or OCEANOGRAPHY assistance. WATER QUALITY SEABIRDS & SHOREBIRDS MARINE MAMMALS

### **Next Steps**





8/4/2011

### **Next Steps**

#### For resource managers:

- Photo access
- Species at risk
- **For researchers:** 
  - Examples of available data
  - Complimentary data set
- **For the public:** 
  - Awareness of GFNMS, FMSA
  - Species recognition



### Summary

20

Connecting Beach Watch to these SIMoN outreach tools will further improve planning and response strategies to vessel spills and boat groundings in GFNMS and MBNMS, enhance public awareness of the National Marine Sanctuaries, and increase the distribution and availability of the Beach Watch data to the public.

### Acknowledgements

21

Jan Roletto, Kirsten Lindquist, Steve Lonhart — Mentors

Lexi Avery — Fellow Hollings Scholar

Scott Chapman — SIMoN Web Developer

**GFNMS and FMSA staff** 

**Beach Watch volunteers** 

**NOAA Student Scholarships team** 

**Regis and Associates** 

