























Program Goal



Improve the survival of California's seabirds by reducing human disturbances at their breeding and roosting colonies on the Central California coast.









Seabird populations are not safe yet!

Some species are still in decline!

Disturbance comes from 3 main sources



1. Low flying aircraft



2. Close approaching boats, kayaks, personal watercraft



3. Humans on Foot

Action Plan



- Education & Outreach
- Enforcement & Coordinated Management
- Monitoring

Technical Advisory Committee

3 Annual Meetings

- NOAA -Maria Brown
 - -Robert Yerena
- Bureau of Land Management
- US Fish and Wildlife Service
- National Park Service
- CA Dept. of Fish and Game

- CA Coastal Commission
- CA Boating and Waterways
- CA State Lands Commission
- CA State Parks
- US Coast Guard



Working Groups

Education and Outreach

Annual Meetings

•SAC Rep: Bob Breen

MBNMS: Lisa Uttal

•USFWS

- California Boating and Waterways
- PRBO Conservation Science
- •NPS
- •Stakeholders (2 pilots and a recreational boater)

Enforcement and Coordinated Management

Next Meeting: March 19

SAC Rep: Bob Wilson

MBNMS: Scott Kathey

NOAA Office of Law Enforcement

•USFWS

- •BI M
- •NPS
- Department of Fish and Game
- California Boating and Waterways
- Stakeholders

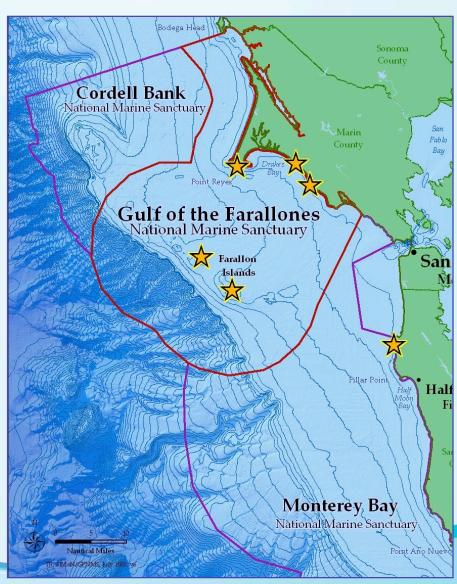


The Marine Life Protection Act and Special Closures

Result: 6 Special Closures

(Integrated Preferred Alternative)

- Point Reyes *
- Point Resistance
- Double Point
- Devil's Slide Rock
- North Farallon Islands
- South East Farallon Island *

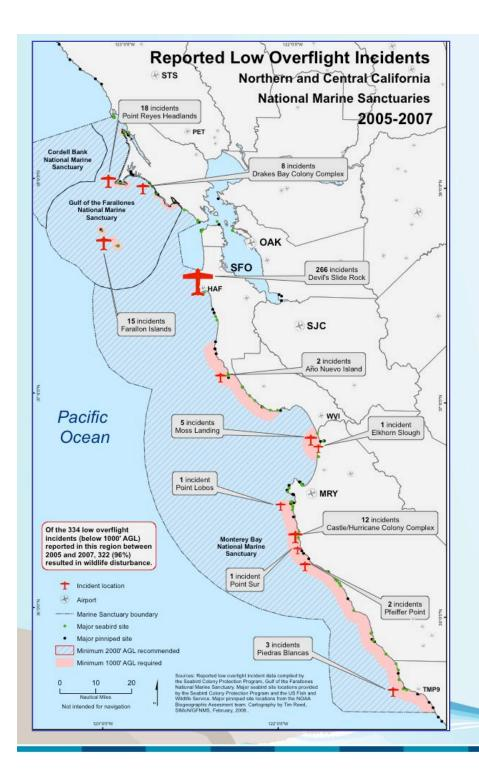


^{*} modification of current closure



NOTICE TO PILOTS

Pilots are requested to maintain a minimum altitude of 2000' AGL over the CHANNEL ISLANDS NATIONAL MARINE SANCTUARY



Of 334 low overflights, flights below 1000', 96% resulted in wildlife disturbance





There is also an increased chance of bird strikes!

Outreach to Pilots 2008



2008 Mailing:



















286 Pilots & Flight schools



Airshows:

- **Dream Machines**
- **EAA Fly-in**
- Wings over Wine County
- California Intl. Airshow


Outreach to Pilots 2008



Presentations:

- 6 Clubs & Associations from Santa Cruz to Petaluma
- Coast Guard Presentation

Poster displays at the Hayward and Half Moon Bay Airports



Outreach to Boaters

Signage:

Monterey Bay, Santa Cruz, Pillar Point, Bodega Bay, Moss Landing and Pt. Reyes

Events:

Over 1,000 stakeholders directly reached in 2008!

- Bodega Bay Fishermen's Festival
- International Sportsmen's Expo
- Fishermen's Swap Meet
- Petaluma River Festival



Attention



All Boaters & Kayakers

Steer Clear of Seabirds

Seabirds are highly susceptible to human disturbances.

Vessels close to cliffs and offshore rocks can disrupt breeding activities and cause adults to permanently abandon their nests.

Keep your distance from breeding and resting sights. Steer around rafts and feeding flocks of seabirds.





Follow these tips and help protect seabirds

- Avoid rocks, reefs, and islands where seabirds rest, feed and nest.
- Note bird behaviors such as head bobbing, calling, or fluttering. These are signs that you are too close.
- While fishing, keep all food and bait covered. Do not throw fishing line overboard, and use barbless hooks or artificial lures when possible.

This project is made possible by the Seabird Colony Protection Program and Gulf of the Farallones National Marine Sanctuary For more information email California.seabirds@noaa.gov or visit our website http://farallones.noaa.gov/ecosystemprotection/seabirdprotect.html

For real-time viewing, visit the Common Murre camera at Devil's Slide Rock http://www.fws.gov/sfbayrefuges/Murre/murrehome.htm

Outreach to Boaters

- Gave presentation to Bay Area Sea Kayakers (BASK)
- Distributed posters, tide books, and Seabird Aware
 Brochures along the North Coast, including: Bolinas, Pt.

 Reyes, Tomales Bay, Bodega Bay, Stinson Beach and in the Santa Cruz Harbor
- Provided Coast Guard Auxiliary with outreach materials at the Jack London Square Fall Boat Show

Hundreds of Tide books, brochures and posters disseminated!

Steer was all for the control of the

Display Poster

The Future

Education and Outreach

- New and Improved Website
- Model a NO Disturbance Airshow
- □ Perks and Benefits for Joining the Network
- Boater Outreach Intern in Monterey Bay Area
- □ Pocket Guide for Boaters
- Outreach on Special Closures and State MPAs



Devil's Slide Rock 2001



Devil's Slide Rock 2007: No Decoys!

The Future

Coordinated Management & Enforcement

- □ Coordinated Wildlife Disturbance Reporting
- ☐ Presenting at IMCC in May
- □ Coordinated Enforcement of Wildlife Protection Laws

























